Our Geography Learning Journey

Key vocabulary:

Map Symbols

Aerial view

Field work

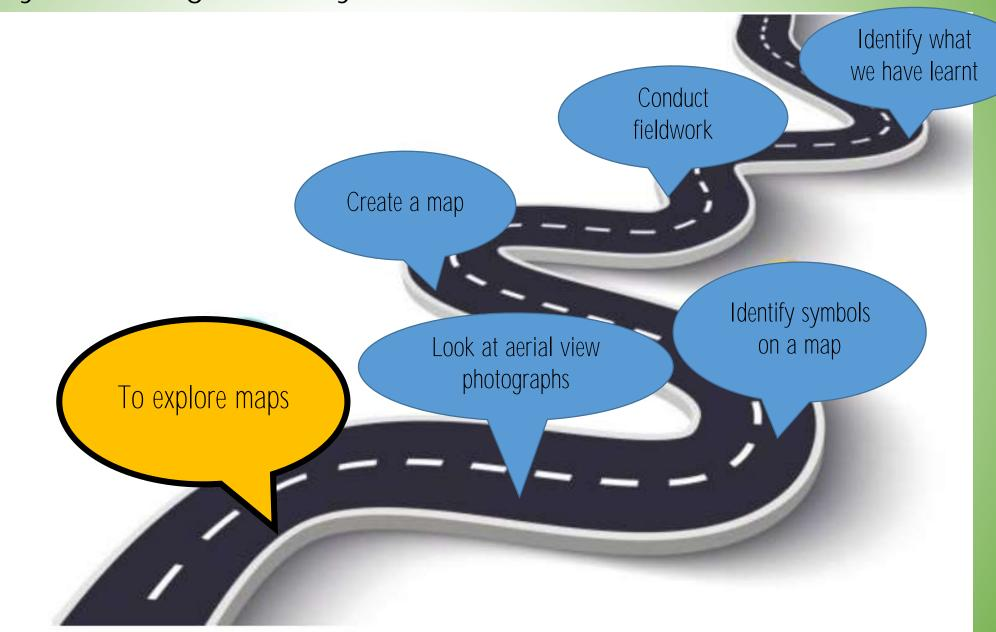
Human feature

Physical feature

Travel

Birds eye view

Ground View



Tuesday 20th February 2024



LQ: Can I explore maps?



Steps to Success

All – I can discuss what I know about maps.

Most – I can ask questions.

Some – I can explain the purpose of a map.

LO: Can I explore maps?



STAR WORDS

maps




















LO: Can I explore maps?

TPs – What did you do on WOW Day? How does it relate to our topic 'Let's explore'?







TPs – Have you seen these before? What are they used for?











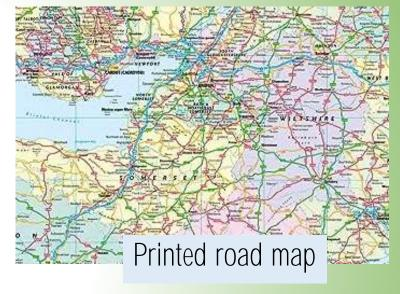
This term in Geography we are going to be looking at maps.

A map is a drawing of different parts of earth. World maps help us identify the different countries. Road and tube maps helps us identify where we need to go.



Road map on a car sat nav







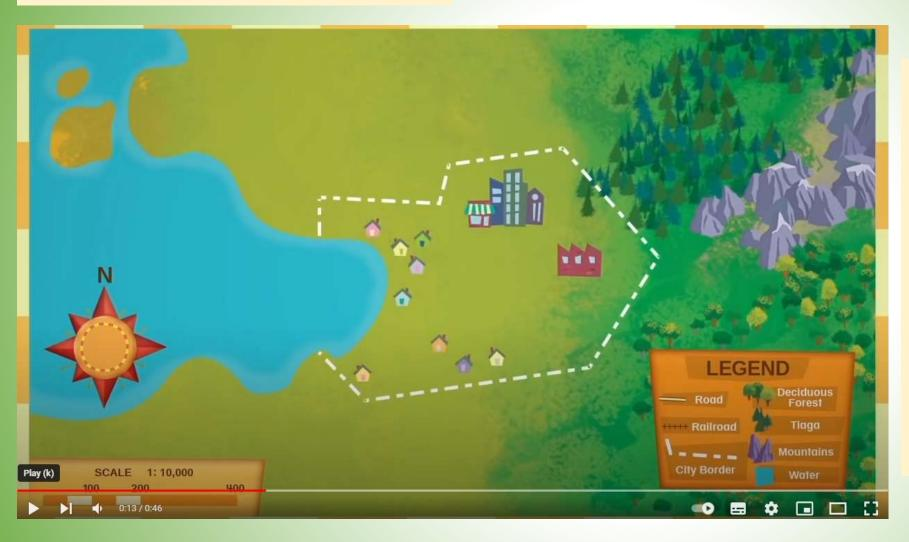
Children's map of London



Tube map

LO: Can I explore maps?

Let's watch a short video about maps:



TPs:

Have you seen a map being used before?

When would you use a map?

Do you think maps are useful? Why?

TPs – What do you now about our school grounds e.g. how many playgrounds do we have? How many benches, where is the office?















