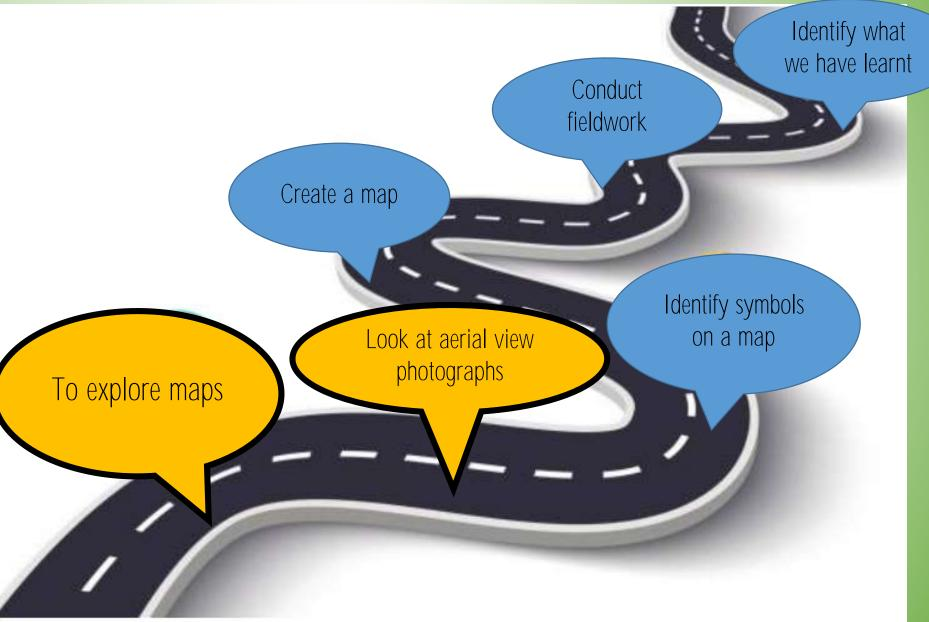
Our Geography Learning Journey

Key vocabulary: Мар Symbols Aerial view Field work Human feature Physical feature Travel Birds eye view Ground View



Monday 26th February 2024



LQ: Can I interpret an aerial view photograph?

Steps to Success



All – I understand what aerial view means Most – I know the difference between aerial view and ground view.

Some – I can discuss why having an aerial view on maps is useful.



LO: Can I interpret an aerial view photograph? **STAR WORDS**

ariel view



bird eye view



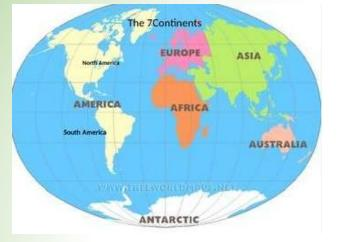
ground view













TPs: What do you remember about maps? What did you notice/ discover about maps?





Sentence_Stems: We are learning about... Maps are...



This week we are going to be looking at aerial views.

An aerial view is, the viewpoint seen from above. This is also known as a 'birds eye view'.

TPs: What is an aerial view? Why might the term *'bird's-eye view' be* used?

Aerial view





Ground level

TPs: What are these images of?

How is an aerial view different from how we see things usually?

How is the ground level view different to an aerial view?





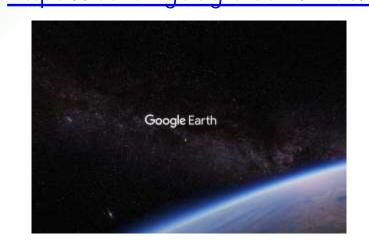




TPs: Is this an aerial view or ground view? How do you know?

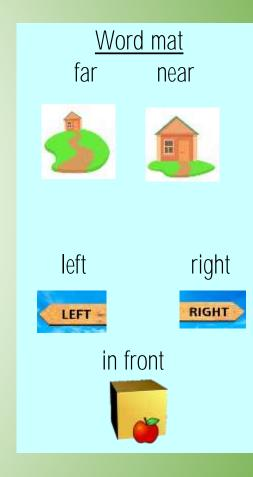
Why do you think maps are shown in aerial view?

We are going to explore Google Earth and type in different locations in aerial view: <u>https://earth.google.com/web/</u>



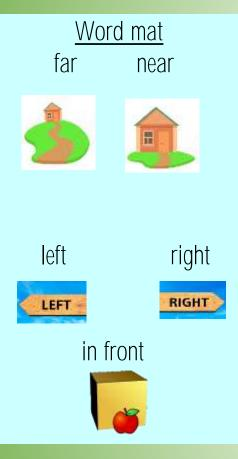
Croydon Town Centre, McDonalds Thornton Heath, mount fuji (volcano), Brighton beach and Kenya.

Can you think of any more locations?



TPs: What can you see when looking at the aerial view?

LQ: Can I interpret an aerial view photograph? We are going to explore Google Earth and type in different locations on ground view: https://earth.google.com/web/





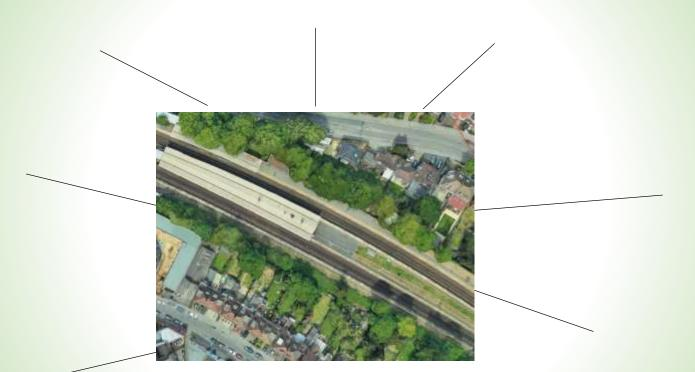
Croydon Town Centre, McDonalds Thornton Heath, mount fuji (volcano), Brighton beach and Kenya.

Can you think of any more locations?

TPs: What can you see when looking at the ground view? How is it ground view different from aerial view? Self Assessment Do you understand what is an aerial view ma

TASK

Write what you can see on the aerial view map of Thornton Heath?



NS - Why do you think maps are shown in aerial view? OR NS – Why would you use and aerial view photograph? Self Assessment

Do you understand what to do?

