Our Geography Learning Journey

Key vocabulary:

Map

Symbols

Aerial view

Field work

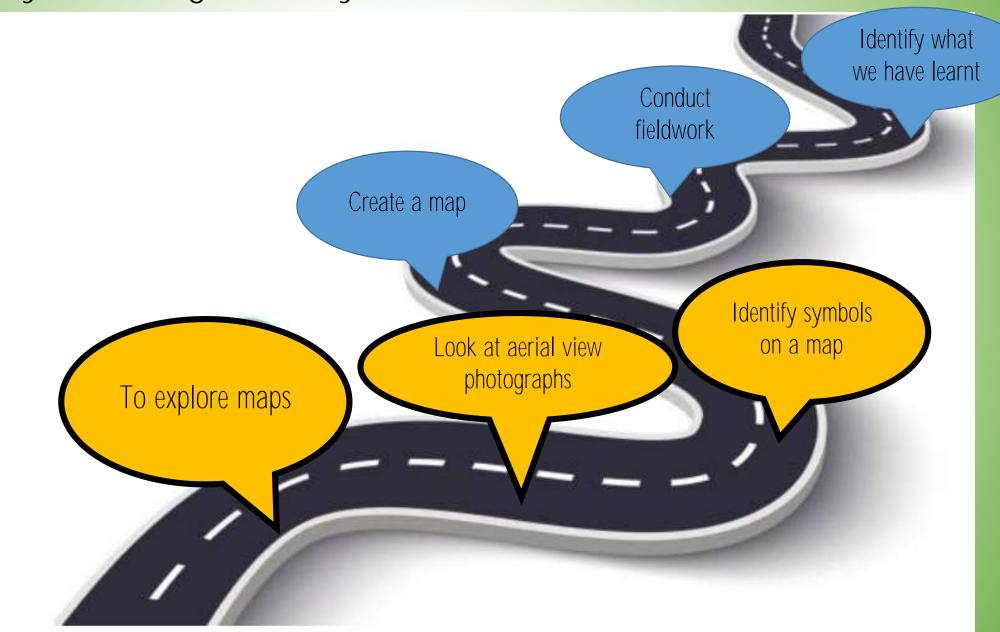
Human feature

Physical feature

Travel

Birds eye view

Ground View



Monday 4th March 2024



LQ: Can I identify symbols on a map?



Steps to Success

All – I can name a symbol.

Most - I can identify symbols.

Some – I can explain what the symbols mean.

Monday 4th March 2024

STAR WORDS

aerial view





maps











Recap

TPs- What is an aerial view?

An aerial view is the viewpoint seen from above. This is also known as a birds eye view.





Monday 4th March 2024

Today we will be looking at maps and identifying symbols.

TPs- Do you recognise these symbols?















Symbols help us to identify things.

Monday 4th March 2024

TPs- What are map symbols? Where do we see map symbols?



A map symbol is used to represent and identify features on a map. They are used to help us understand what things are such as school, shops, hospitals, roads, parks etc.

Monday 4th March 2024

Let's find out more about map symbols and how to follow a map.



https://www.bbc.co.uk/bitesize/topics/zgj3n9q/articles/zjd66v4

Monday 4" March 2024

Maps are too small to contain lots of writing; instead, symbols are used to represent real-life features, such as roads, buildings and important landmarks. This makes the maps easier to read.

Let's take a look at these symbols.















shops

Monday 4th March 2024

TPs- What do you think these symbols represent?

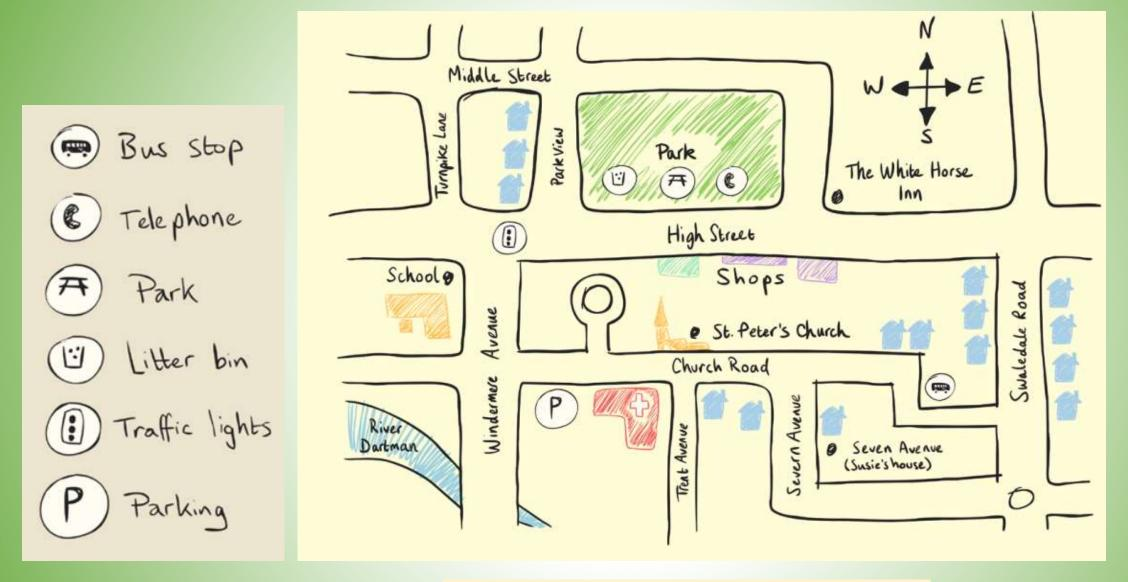








Monday 4th March 2024



Use the key to help you.

TPs- What are these symbols?

Monday 4th March 2024

London underground map



TPs: What symbols can you identify?

Monday 4th March 2024

Road map



TPs: What symbols can you identify?

Self assessment

Do you understand how to find symbols on a map?



Monday 4th March 2024

Location map




TPs: What symbols can you identify?

Monday 4th March 2024

TASK

With a partner, look at the maps on the tables and locate different symbols. Tell your partner or an adult what the symbols are.

















Discussion based lesson. Children to explore different maps, identify map symbols and discuss what they represent.

Self assessment

Do you understand the task?

